

Bicycle parking

- Introduction
- Context
- Design principles
- CASE: transformation of Utrecht
 Central station 2016 2022







Infrastructure



Heavy Rai



Public Transport



Power



Urban Development



Light Rail



Mobility

Movares



- Bicycleparking all over the Netherlands
- Varying from expansion of 120 12.000 parking spots



Jatte naam (jaar) Almere Centrum (2017) Almere Poort (2017) Amsterdam Amstel (2017) Amsterdam Holendrecht (2016)	Apelaoom (2017) Arkel (2017) Arnhem Velperpoort (2017)	arecm (2 veld Cen veld Zuic n (2016)	Bloemendaal (2017) Bodegraven (2018) Boskoop Snijdelwijk (2017)	Boven-Hardinxveld (2018) Boxmeer (2017) Buitenpost (2017)		De Westereen (2017) Den Dolder (2017) Den Haag HS (2017)	יססו	Dieren Luia (2017) Dieren (2017) Doetinchem - fase 2 (2017)	Dordrecht Stadspolders (2018) Dordrecht Zuid Dronniip (2017)	Eindhoven Enschede	Enschede Kennispark Ermelo (2017)	Etten Leur (2017) Eysden (2018) Franeker (2018)	Gaanderen (2017) Geldermalsen 2018	Goor (2017) Gorinchem (2017)	Gouda (2018) Gouda Goverwelle	Grijpskerk (2017) Groningen Noord (2017) Haadaanse Saaraanse (2018)	Haarlem spaarnwoude (2018) Halfweg-Zwanenburg (2017) Hardinweld Gieccendam (2018)	endar	501	Hillegom (2018) Hollandsche Rading (2017) Holten (2018)	Hoogezand-Sappemeer (2016) Houthem-St. Gerlach	in de Z rden C		Lelystad (2017) Loppersum (2016) Maarn (2017)	Maastricht (2017) Martenshoek (2017)	/ Amsterda / Vennep (2	Nieuwekerk a/d Ijssel (2018) Nijmegen Dukenburg (2018) Niimenen Heilendaal (2017)	igen Lent (wijk (2017)	Rijswijk Pyramideplein (2018) Rotterdam Alexander (2018) Rotterdam Centraal (2018)	bard ord (2	Sassenheim (2017) Scheemda (2017)	Sliedrecht (2018) Sliedrecht Baanhoek (2018)	Sneek (2018) Soest Zuid (2017)	-	Utrecht knoopstalling (2017) Utrecht Leidsche Rijn (2018) Utrecht Overvecht (2017)		Veenwouden (Feanwaigen) (2019) Voorhout (2017)
														ĂĂ	à à i											à à i		ĀĀ						AAI		ÀÀI	
	÷	÷		÷	÷÷		···· 🛱 ···· 🛱 ···· [÷		····.		÷	····		···		÷	÷	···· + ··· + ··	·· 🖨 ··· 🛱 ··· 🛱	····	· + · · · + · · · ·	÷	÷	····		÷	····	 · · · · · · · · · · · · · · · · · · ·	···· (=)···· (=	···· + ··· + ··	··· 🛉 ···· 🛉 ·		·· 🛱 ···· 🛱 ···· [÷	···· 🛊 ···· 🛊 ····	÷

TYPES OF PARKING

65%

20%

Ratio around train stations in the Netherlands



TYPES OF PARKING

- 1. Ground level parking unguarded with lockers
 - Built parkings unguarded
- Built parkings guarded (check in/out system), without presence of guard/staff
- 4. Built parking guarded with presence of guard













A lot of attention is spent on a good flow of the travellers
































"Bicycle parking in the Netherlands"

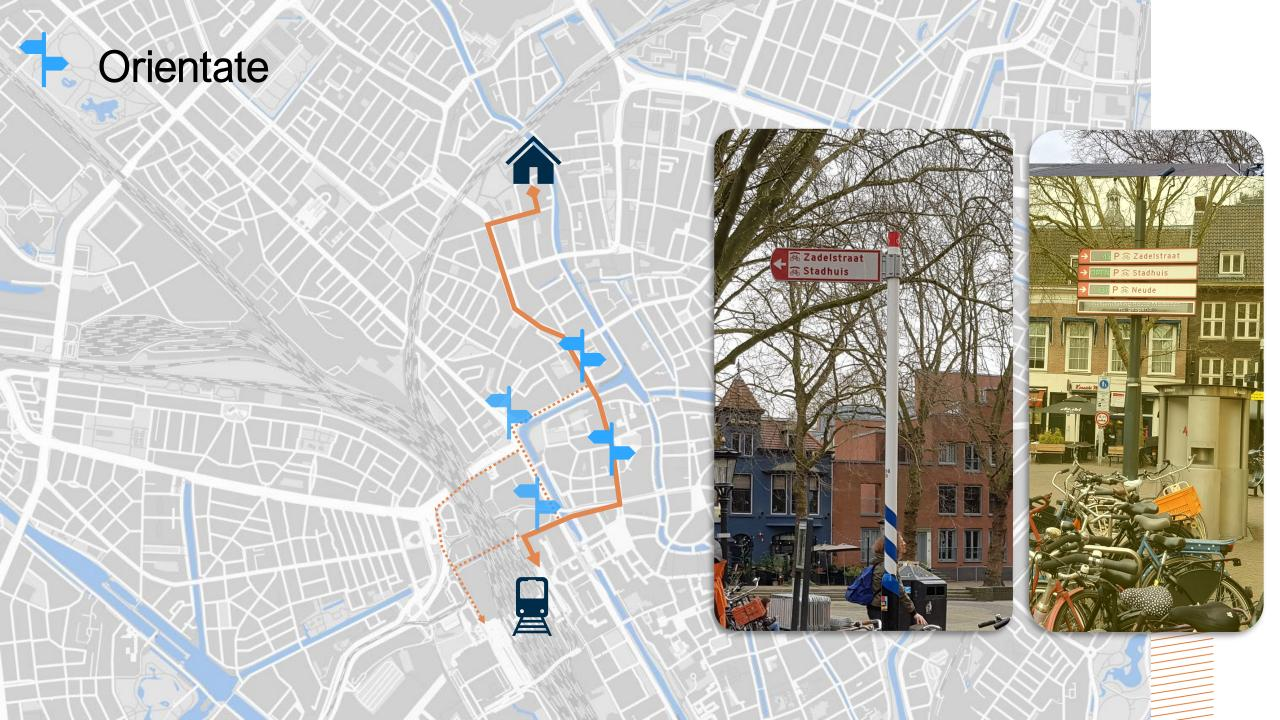


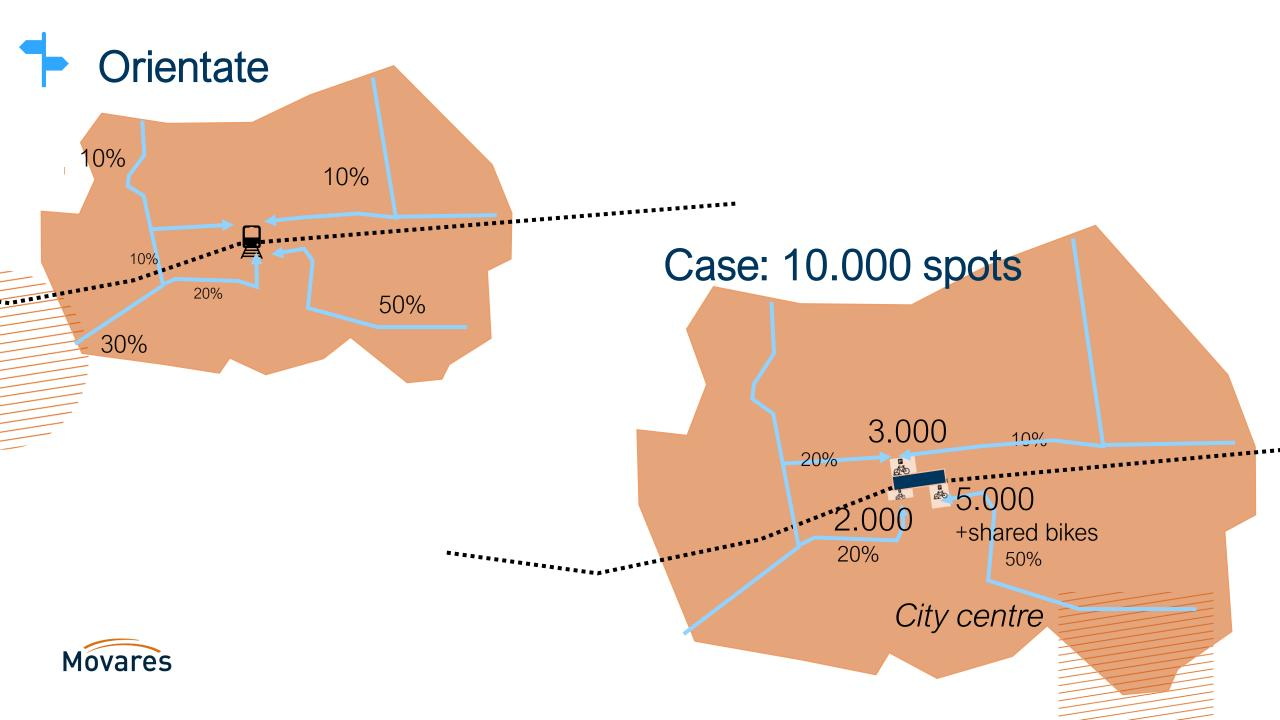


























Mahlerplein

....































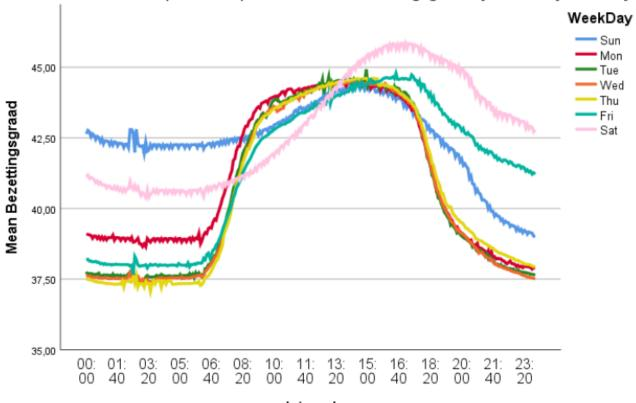












Stationsplein: Multiple Line Mean of Bezettingsgraad by Interval by WeekDay

Interval

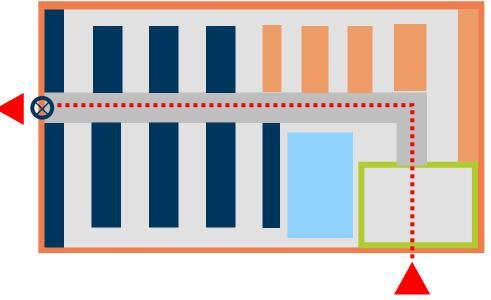






STATION 2 minute walk 60

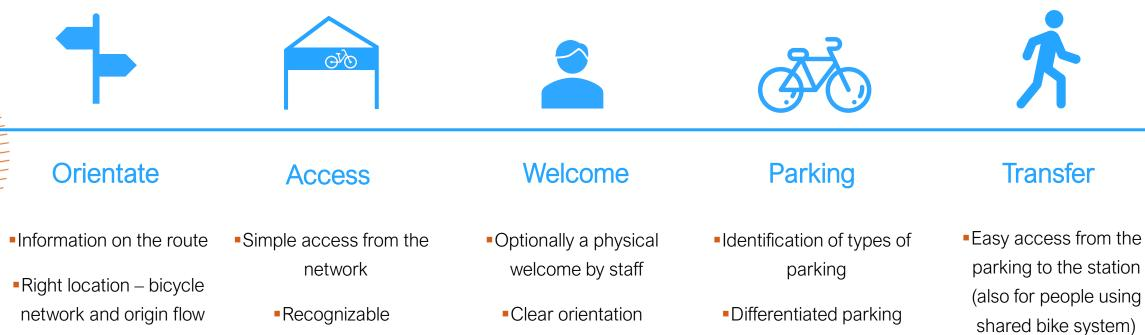
2 minute walk from parking to travel domain (around 100 metres)







Design principles




Short route to the
 destination



 Information about the parking itself Quality (bright, readable)

- Differentiated parking (regular, crates, cargo, lockers)
- Help people remember where they parked
 - Use of data

CASE: Transformation of Utrecht from 2016 -2022

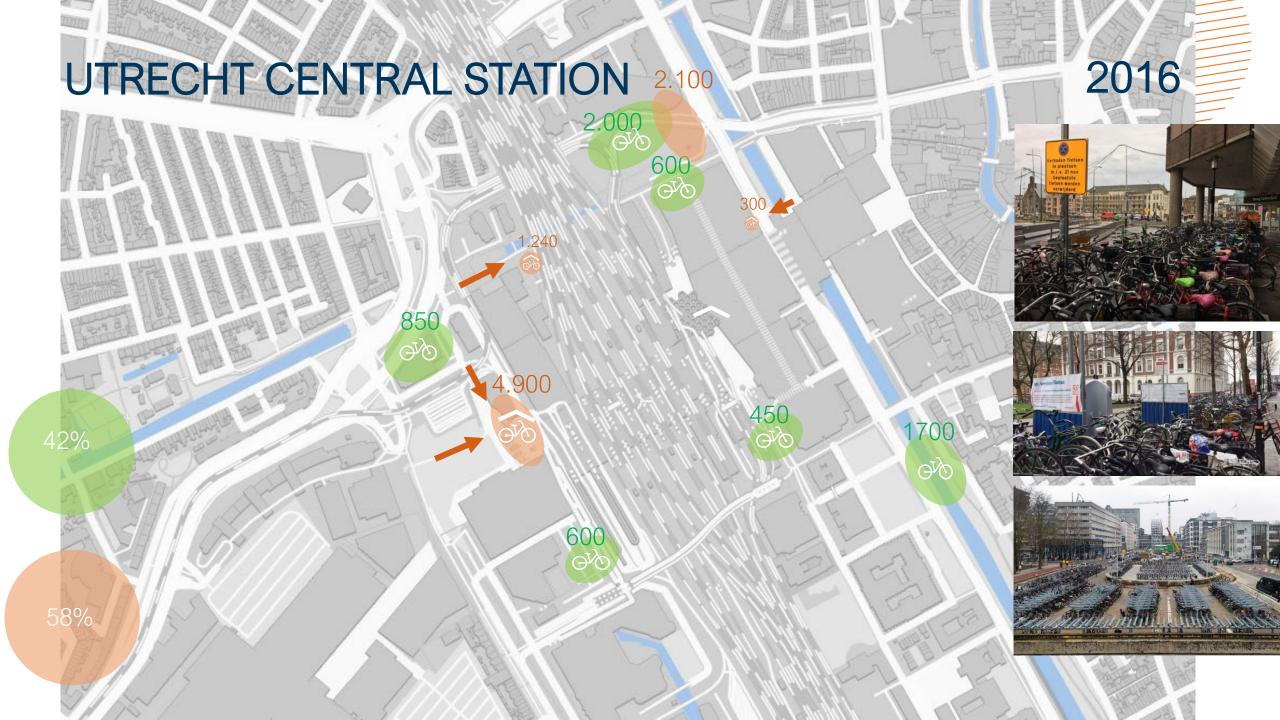






UTRECHT CENTRAL STATION




























Source: http://www.bouwpututrecht.nl/metamorfose-030/

-

2018





2022, Movares Europe

All rights reserved and copyrighted. Nothing from this release may be reproduced, stored in an automated data file or disclosed in any form or by any means, electronic, mechanical, by photocopying, recording, or otherwise, without prior written with permission of Movares.



+ 316 5120 5036



simone.jorink@movares.nl



www.linkedin.com/in/simonejorink



www.movares.nl www.studiosk.nl www.instagram.com/studiosk_movares/

